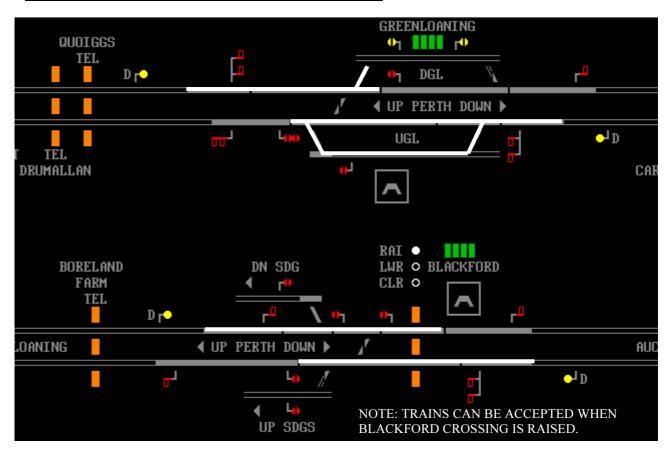
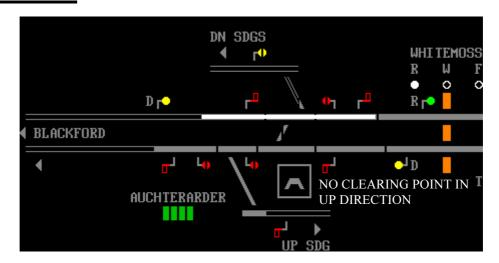
# **North East Scotland Clearing Points**

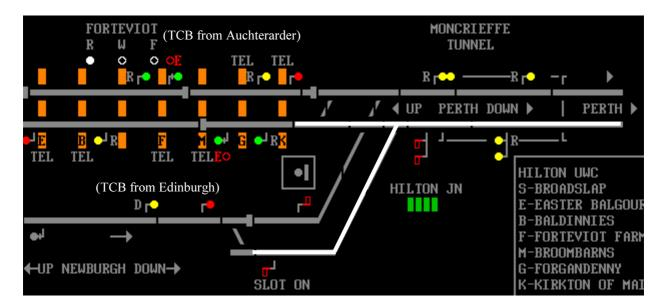
#### **Greenloading and Blackford**



#### **Auchterarder**



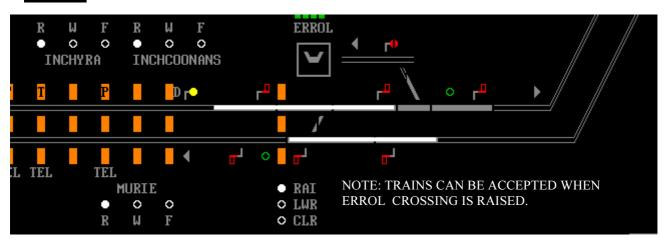
#### **Hilton Junction**



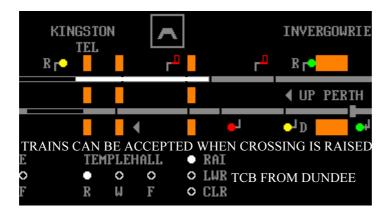
#### **Barnhill**



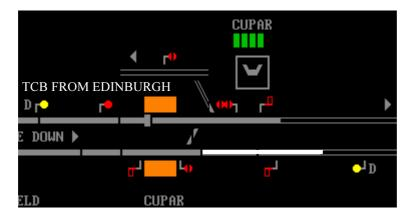
#### **Errol**



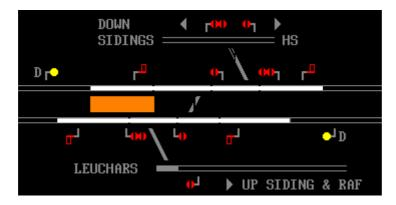
#### Longforgan



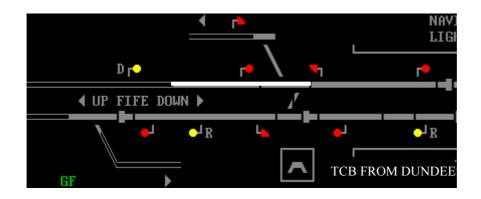
#### **Cupar**



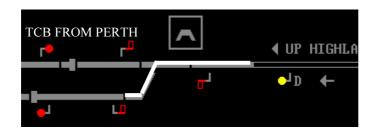
#### **Leuchars**



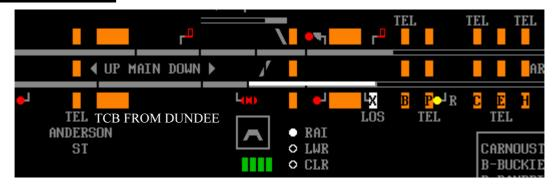
#### **Tay Bridge South**



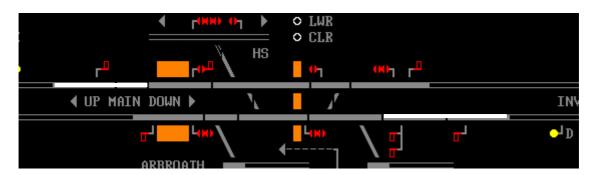
## **Stanley Junction**



#### **Carnoustie**



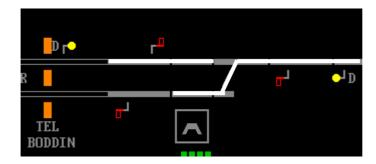
## **Abroath**



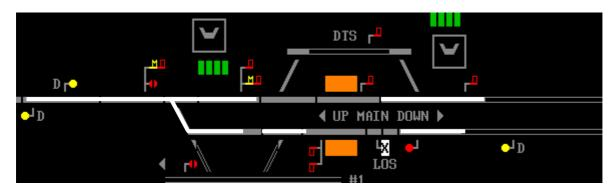
## **Inverkeilor**



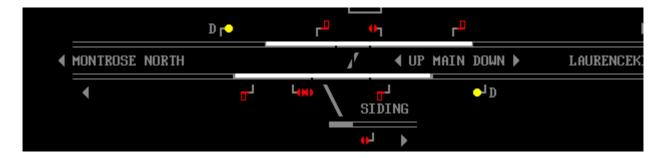
## <u>Usan</u>



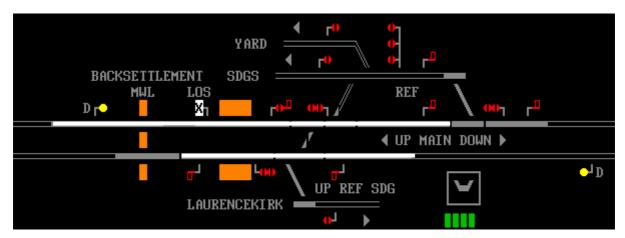
#### **Montrose**



## **Craigo**



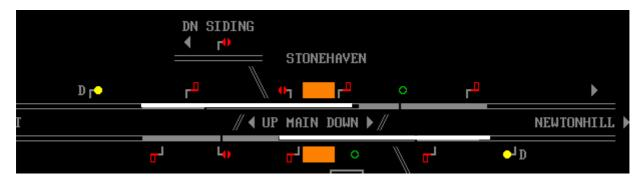
## **Craigo**



## **Carmont**



## **Stonehaven**



## **Newtonhill**

